TITLE

PLANNING PROPOSAL NO.68/2014 Report S55 EP&A Act in respect of including the footings of the Sergeants Residence/Police Station as a Heritage Item in Gosford LEP 2014 (IR 14431515)

Department: Governance & Planning

Service Unit: Sustainable Corporate & City Planning

The following item is defined as a planning matter pursuant to the Local Government Act, 1993 & Environmental Planning & Assessment Act, 1979

Disclosure of political donations and gifts - s147 Environmental Planning and Assessment Act (EP&A Act).

"A relevant planning application means: (a) a formal request to the Minister, a council or the Director-General to initiate the making of an environmental planning instrument or development control plan in relation to development on a particular site", i.e. a Planning Proposal. The object of Section 147 is to require the disclosure by a person of relevant political donations or gifts when a relevant planning application is made to Council per s147(4).

Council is initiating the subject Planning Proposal, therefore it is not a 'relevant planning application' that requires disclosure per Section 147(4).

EXECUTIVE SUMMARY

On the 21 January 2014 Council resolved to investigate whether the footings of the Sergeants' residence/police station should be included as a heritage item in Gosford LEP 2014. An Archaeological Assessment has since been undertaken and recommends that the site of the former Sergeants' residence/police station on Lot 6 Sec 81 DP758466 Mann Street, Gosford be included in the LEP. In addition, the Assessment also identified footings of the police stables on Lot 1 DP 123370 corner of Mann Street and Georgiana Terrace, and recommends that these also be included as a heritage item in Gosford LEP 2014.

The Planning Proposal addresses the findings of the Archaeological Assessment by proposing to include the site of the Sergeants' residence/police station and the footings of the police stables as a heritage items in Gosford LEP 2014. It is proposed to identify the site of the Sergeants' residence/police station as a separate item to the adjacent School of Arts building, given that it is located on a different allotment. However, as the footings of the police stables are on the same allotment as the School of Arts it is reasonable to include these footings as an addition to the heritage item on Lot 1 DP 123370.

The demolition of the Gosford Public School buildings is underway in accordance with per the development consent. It will be necessary to undertake a further detailed archaeological assessment of the Sergeants' residence/police station and stables footings after this process has been completed and prior to future development of the site.

BACKGROUND

Reason for Referral to Council: This report discusses merits for Council's consideration and decision of whether or not to prepare a Planning Proposal (PP) (which, if supported by

Department of Planning & Environment would result in an amending LEP), pursuant to Section 55 Environmental Planning & Assessment Act, 1979 (State).

On 21 January 2014 Council considered a report regarding miscellaneous amendments to Gosford LEP 2014. At that meeting Council resolved, in part:

F The General Manager investigate whether the footings of what is known as the Sergeants' Residence/first police station, corner Manns Street & Georgiana Terrace, Gosford, should be included as part of Item 36 in the Heritage & Mapping Amendments.

This report addresses the issues related to including these footings as a heritage item in Gosford Local Environmental Plan (LEP) 2014.

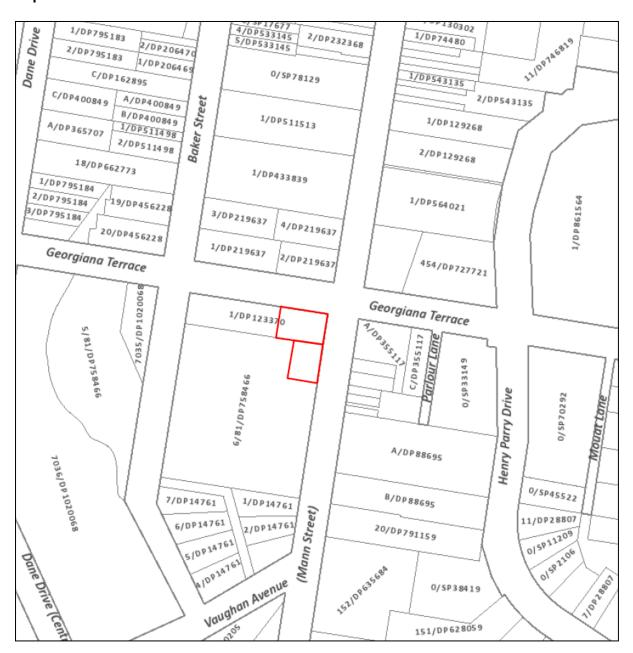
Application Received: N/A

Environmental Planning Instrument – Current Zone: B4 Mixed Use under Gosford Local Environmental Plan 2014

Area: 1085 m²

Recommendation: for support

Map:



Landuse History:

In 1968 the subject land was zoned Special Use 5(a) School under Gosford Planning Scheme Ordinance (GPSO). A comparable zone of Special Use Zone – School was continued in Gosford City Centre LEP 2005 and SP1 Educational Establishment under Gosford City Centre LEP 2007.

In 2014, the land was zoned B4 Mixed Use under Gosford LEP 2014.

In 1988 Schedule 8 Environmental Heritage was included in the GPSO with one of the items being "Former School of Arts, corner Mann Street and Georgiana Terrace, Gosford".

The "Former School of Arts" was identified as a heritage item in both the Gosford City Centre LEP 2005 and the Gosford City Centre LEP 2007. On the heritage maps accompanying both

of these LEPs the School of Arts heritage item also included two of the school classroom buildings to the west.

In 2014 the "Former School of Arts" was listed in Schedule 5 Environmental Heritage of Gosford LEP 2014 as a heritage item (Item No 36). The accompanying LEP heritage map identified all of Lot 1 DP 123370 as accommodating the item even though the School of Arts building only occupied part of the lot.

On 21 January 2014 Council considered a report regarding miscellaneous amendments to Gosford LEP 2014. Council resolved to "amend Schedule 5 Environmental Heritage and maps as set out in Attachment D".

One of the proposed amendments in Attachment D related to the "Former School of Arts" heritage item as set out below.

Land Description	Item Name	Item No	Reason for Amendment
Lot 1 DP 123370	Former	36	The heritage item is for the School of Arts
corner Mann St	School of		building whereas the map identifies the
and Georgiana	Arts		whole of Lot 1 DP 123370. Map to be
Terrace, Gosford			amended to show the building only.

On 21 March 2014, Gosford Development Control Plan (DCP) 2013 was amended by the insertion of Chapter 4.4 Gosford Waterfront. This chapter was in accordance with the DCP approved by the Director General of Planning and Infrastructure.

With regards to the Gosford Public School and Former School of Arts Building site, DCP Chapter 4.4 lists several controls relevant to heritage, one of which is:

The assessment and management of the stone footings of the former Police Superintendent's House (adjacent to the Former School of Arts building) shall be considered prior to excavation.

'Gateway' planning process

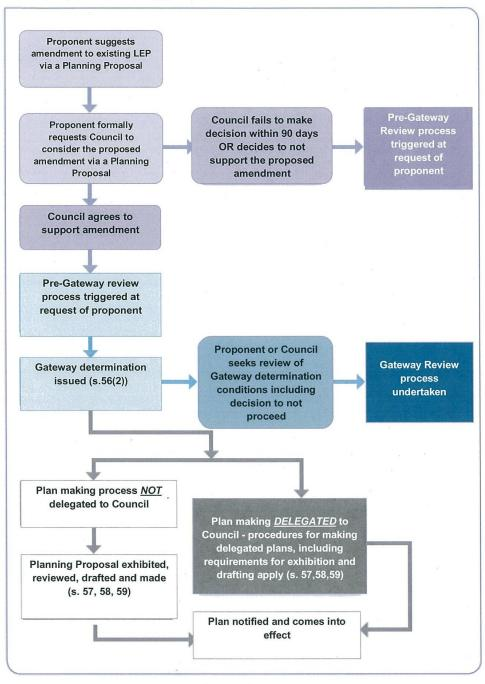
A Local Environmental Plan (LEP) is a legal instrument that imposes zoning of land, standards to control development and other planning controls.

A Planning Proposal application is the mechanism by which a LEP is amended.

The aim of the Gateway planning process is to enable early consideration by the Department of Planning & Environment (DP&E) and if supported then early public consultation. The Gateway process ensures that there is sufficient justification from a planning perspective to support a change to statutory planning provisions. The Gateway therefore acts as a checkpoint before significant resources are committed to carrying out technical studies, where these may be required.

Certain plan making functions may be delegated by Department of Planning & Environment to Council (see Planning Circular PS12-006).

LEP plan making process



ASSESSMENT

This Planning Proposal has been drafted in accordance with Section 55 of the Environmental Planning and Assessment Act, 1979 and the Department of Planning & Environment's A Guide to Preparing Planning Proposals and Guide to Preparing Local Environmental Plans.

A gateway determination under Section 56 of the Environmental Planning and Assessment Act is requested from the Department of Planning and Environment.

Part 1 Objectives or Intended Outcomes

Section 55(2)(a) A statement of the objectives or intended outcomes of the proposed instrument.

The objective/intended outcome of the Planning Proposal is to include the site (i.e. footings and walls) of the Sergeants' Residence/first police station as a heritage item in Gosford LEP 2014.

Council's resolution of 21 January 2014 stated:

F The General Manager investigate whether the footings of what is known as the Sergeants' Residence/first police station, corner Manns Street & Georgiana Terrace, Gosford, should be included as part of Item 36 in the Heritage & Mapping Amendments.

Item 36 is the Former School of Arts on Lot 1 DP 123370, corner Mann Street and Georgiana Terrace. The site of the Sergeants' residence/police station is located on adjoining Lot 6 Sec 81 DP758466, Mann Street, Gosford. As the site is a separate heritage item to the School of Arts and is located on a different parcel of land, it is considered that the Sergeants' residence/police station should not be listed as part of Item 36, but as a separate item. As the proposed item relates to the footings, walls and other subsurface remains, and not to a building, it is proposed to list it as an archaeological heritage item.

An investigation as to the heritage significance of the Sergeants' residence/police station was commissioned by Council in June 2014. The resultant study was undertaken by Edward Higginbotham & Associates and titled, "Archaeological Assessment of the Site of the Former Police Station & Sergeant's Quarters, Mann Street and Georgiana Terrace, Gosford, NSW, 2250".

The Archaeological Assessment also identified the footings of the police stables on Lot 1 DP 123370 at the rear of the School of Arts building and recommends that these footings should be included as a heritage item. As they are on the same parcel of land as the School of Arts it is reasonable to amend the description of Item 36 to include the footings of the police stables.

Part 2 Explanation of Provisions

Heritage Items

Part 1

Section 55(2)(b) An explanation of the provisions that are to be included in the proposed instrument.

The objectives/intended outcomes are to be achieved by amending Schedule 5 Environmental Heritage of Gosford LEP 2014 in the following manner:

i ait i - Hentage items						
	Suburb	Item Name	Address	Property Description	Significance	Item No
	Gosford	Former School of Arts and footings of police stables	Mann Street and	Lot 1, DP 123370	Local	36

Part 3	Archaeological Sites						
Suburb	Item Name	Address	Property Description	Significance	Item No		
Gosford	Site of former Sergeants'	20 Mann Street	Part of Lot 6 Sec 81	Local	A25		

DP 758466

Also the Heritage Map, HER_015CA, is to be amended to indicate the location of the heritage item on the relevant parts of Lot 6 Sec 81 DP758466 and Lot 1 DP 123370.

Section 55(2)(d) If maps are to be adopted by the proposed instrument, such as maps for proposed land use zones, heritage areas, flood prone land – a version of the maps containing sufficient detail to indicate the substantive effect of the proposed instrument.

Attachment A to this report contains all relevant mapping to the Planning Proposal.

Part 3 Justification for objectives & outcomes

residence/police

station

Section 55(2)(c) The justification for those objectives, outcomes and provisions and the process for their implementation (including whether the proposed instrument will comply with relevant directions under section 117).

Section A Need for the Planning Proposal

1 Is the Planning Proposal a result of any strategic study or report?

The Planning Proposal originated from an archaeological report which identifies the site of the Sergeants' residence/police station and footings of the police stables to be of local heritage significance as set out below.

The site of the former Police Sergeant's Quarters or Police Station is significant because it was formerly part of the government precinct at Gosford, where public buildings were concentrated, including the former courthouse and later council chambers. The site was also located in the former Police Paddock.

The surviving sandstone walls of the former Police Station and Sergeant's Quarters indicate aspects of traditional building technology.

The site has the potential to contribute to a number of archaeological research themes in historical archaeology. These include the layout of public buildings in towns in regional New South Wales, the conditions of life and work in public service, the standard of living of public servants and police officers.

The site of the former Police Station and Police Sergeant's Quarters is a rare survival of an archaeological site in Gosford.

The combination of watch house or police station and quarters for the officers and their families is a pattern of development across New South Wales.

The recommendations of the Archaeological Assessment, relevant to the Planning proposal are:

- The site of the former Police Station and Police Sergeant's Quarters, together with the Police Stables and other outbuildings, has been assessed as possessing local significance. These archaeological sites should therefore be conserved and listed on the Gosford LEP 2014 as an archaeological site or precinct.
- The listing of the archaeological site should include both Lot 1, DP 123370 and Lot 6, Section 81, DP 758466.
- 2 Is the Planning Proposal the best means of achieving the objectives or intended outcomes, or is there a better way?

The Planning Proposal is the only means of achieving the objective of listing the site of the Sergeants' residence/police station and police stables as heritage items in Gosford LEP 2014.

Section B Relationship to strategic planning framework

Is the Planning Proposal consistent with the objectives and actions contained within the applicable regional or sub-regional strategy (including the Sydney Metropolitan Strategy and exhibited draft strategies)?

The Central Coast Regional Strategy (CCRS) applies to the subject lands. The Planning Proposal consists of adding additional heritage items to the Gosford LEP 2014 which is consistent with the following action of the regional strategy:

Action 6.8 Ensure LEPs facilitate conservation of Aboriginal and non-Aboriginal heritage

3a Does the proposal have strategic merit and is it consistent with the Regional Strategy and Metropolitan Plan, or can it otherwise demonstrate strategic merit in light of Section 117 Directions?

The CCRS has been addressed in Question 3 and Section 117 Directions are addressed in Question 6

Does the proposal have site-specific merit and is it compatible with the surrounding land uses, having regard to the following: the natural environment (including known significant environmental values, resources or hazards) and the existing uses, approved uses, and likely future uses of land in the vicinity of the proposal and the services and infrastructure that are or will be available to meet the demands arising from the proposal and any proposed financial arrangements for infrastructure provision.

The inclusion of the Sergeants' residence/police station site and police stable footings as heritage items will ensure their conservation within the wider Gosford Public School site which is proposed to be redeveloped.

4 Is the Planning Proposal consistent with the local Council's Community Strategic Plan, or other local strategic plan?

The Community Strategic Plan – Gosford 2025 applies to the subject land. The Planning Proposal is consistent with the following strategy:

A2.2 Honour and celebrate Gosford's history and its people.

The identification of the Sergeants' residence/police station site and police stables footings as heritage items is one way that Gosford's history can be honoured.

5 Is the Planning Proposal consistent with applicable State Environmental Planning Policies?

The proposed addition of heritage items to Gosford LEP 2014 is not inconsistent with any SEPP.

6 Is the Planning Proposal consistent with applicable Ministerial Directions (Section 117 directions)?

The proposed addition of heritage items to Gosford LEP 2014 complies with all Section 117 Directions.

Direction 2.3 Heritage Conservation

This direction applies when a relevant planning authority prepares a planning proposal and requires planning proposals to facilitate the conservation of items, places, buildings, works, relics, moveable objects or precincts of environmental heritage significance to an area, in relation to the historical, scientific, cultural, social, archaeological, architectural, natural or aesthetic value of the item, area, object or place, identified in a study of the environmental heritage of the area.

An Archaeological Assessment has been undertaken which identifies the site of the Sergeants' residence/police station and footings of the police stables as having local

heritage significance. The Planning Proposal seeks to include these archaeological items in the Gosford LEP 2014 which is consistent with this Direction.

Direction 4.1 Acid Sulfate Soils

A Planning Proposal shall not be prepared that proposes an intensification of land uses identified as having a probability of containing acid sulfate soils unless the council has considered an acid sulfate soils study.

Part of the subject land is identified as Acid Sulfate Soil Class 4. As the Planning Proposal seeks to include heritage items in the Gosford LEP 2014 and not the intensification of land use, the Planning Proposal is considered consistent with this Direction.

Direction 4.4 - Planning for Bushfire Protection

This direction applies when a relevant planning authority prepares a planning proposal that will affect, or is in proximity to land mapped as bushfire prone land. In the preparation of a planning proposal the relevant planning authority must consult with the Commissioner of the NSW Rural Fire Service following receipt of a gateway determination.

The subject land is not shown as being bushfire prone on the maps produced by the Rural Fire Service, therefore the Planning Proposal is not required to be referred to the Rural Fire Service for comment.

Direction 5.1 Implementation of Regional Strategies

This Direction requires Planning Proposals to be consistent with a Regional Strategy released by the Minister for Planning and Infrastructure.

The Planning Proposal is considered to be consistent with the objectives and actions contained in the Central Coast Regional Strategy 2006 – 2031 as indicated in the response to Question 3 above.

Direction 6.1 – Approval and Referral Requirements

This Direction requires a Planning Proposal to minimise the inclusion of concurrence/consultation provisions and not identify development as designated development.

This Planning Proposal is consistent with this direction as no such inclusions, or designation is proposed.

Direction 6.2 - Reserving Land for Public Purposes

A planning proposal must not create, alter or reduce existing zonings or reservations of land for public purposes without the approval of the relevant public authority and the Director-General of the Department of Planning (or an officer of the Department nominated by the Director-General).

The Planning Proposal does not propose to alter the zoning of the land which is owned by the Department of Education and Communities.

Direction 6.3 – Site Specific Provisions

The Planning Proposal is consistent with this Direction as no site specific provisions are included.

Section C Environmental, social and economic impact

7 Is there any likelihood that critical habitat or threatened species, populations or ecological communities, or their habitats, will be adversely affected as a result of the proposal?

The subject land does not contain any endangered ecological communities or regionally significant vegetation. Bells vegetation mapping identifies the vegetation on site as disturbed regrowth. This regrowth classification correlates with the Archaeological Assessment which noted that there are a number of trees or saplings that have grown around the sandstone ruins.

8 Are there any other likely environmental effects as a result of the Planning Proposal and how are they proposed to be managed?

No, there are no other environmental effects likely to result from this Planning Proposal.

9 How has the Planning Proposal adequately addressed any social and economic effects?

The Planning Proposal seeks to protect a part of Gosford's history which is of social benefit to the community.

The subject land is located within the Gosford City Centre as identified in the Gosford LEP 2014 and forms part of the Gosford Waterfront precinct in Gosford DCP 2013. Identifying the sites of the Sergeants' residence and police stables as heritage items will not prevent the potential future development of the site. Options could range from incorporating the relics into the future development as a feature of the building or landscape, to obtaining a photographic archive of the relics once their heritage significance has been established through an archaeological investigation.

Section D State and Commonwealth interests

10 Is there adequate public infrastructure for the Planning Proposal?

The Planning Proposal will have no effect on public infrastructure.

11 What are the views of State and Commonwealth Public Authorities consulted in accordance with the gateway determination, and have they resulted in any variations to the Planning Proposal?

No consultations have yet been formally undertaken with State and Commonwealth agencies as the gateway determination has not yet been issued.

However, the Central Coast Regional Development Corporation (CCRDC), who is managing the Gosford Waterfront land as a State Significant Site, has been provided with a copy of the Archaeological Assessment and has provided comments as per Attachment B.

Essentially, the main concerns of the CCRDC are:

this particular site was rezoned in February 2014, following extensive community consultation and subsequent approval by the Minister of Planning and Infrastructure to a State Significant Site (SSS) Study and gazettal of SEPP Amendment (Gosford Cultural Precinct) 2014. The approved SSS Study considered matters of heritage significance and appropriate controls are included in the site specific Gosford Waterfront Development Control Plan that the Director General of the Department of Planning and Infrastructure approved on 26 March 2013. We are of the opinion that this recently approved planning framework provides sufficient controls for the management of items of heritage or potential significance on the former Gosford Public School site.

the archaeological assessment confirms that no above ground surface remains of the Police Stables were identified and that in situ remains may survive underneath the ground surface. We note that the construction of the demountable footings would have significantly disturbed this area and our geotechnical investigations indicates significant site disturbance across the site. There is a possibility that the remains have already been destroyed and we are of the opinion that the presence (or not) and actual condition of any remains should be confirmed prior to any consideration for listing within the Gosford LEP 2014.

Comment

The provisions of SEPP Amendment (Gosford Cultural Precinct) 2014 have been incorporated into Gosford LEP 2014.

The Gosford Waterfront DCP has been incorporated into Gosford DCP 2013 as Chapter 4.4 Gosford Waterfront.

Chapter 4.4 of Gosford DCP 2013 addresses the heritage significance of the Sergeants' residence/police station with the following control:

The assessment and management of the stone footings of the former Police Superintendent's House (adjacent to the Former School of Arts building) shall be considered prior to excavation.

The NSW Heritage Act 1977 protects the State's natural and cultural heritage and contains measures to protect archaeological resources that relate to the settlement of the area that comprises NSW, not being Aboriginal Settlement, and that are of state or local heritage significance. The Archaeological Assessment prepared by Edward Higginbotham and Associates has determined that the sites are of local significance, and in particular that the site of the former Police Station and Police Sergeant's Quarters is a rare survival of an archaeological site in Gosford. The Heritage Act, 1977 protects these archaeological relics by requiring that any disturbance to those relics is carried out in accordance with an excavation permit issued by the Heritage Council of NSW (Section 139(1)).

Even though the archaeological relics are protected from disturbance under the Heritage Act, by listing the known relics under the Gosford LEP 2104 as heritage items, they become matters to be considered at the development application stage.

Clause 5.10 of Gosford LEP 2014 has the objective "to conserve the environmental heritage of Gosford" and requires development consent for any works, excavation or demolition on a site containing a heritage item.

With regards to the Police Stables, the Archaeological Assessment notes:

the original topography appears to have been little changed, except for minor disturbance caused by the surfacing of yards and piers for timber framed classrooms. This assessment suggests that below ground archaeological remains will survive with either minor to part disturbance.

The timber framed classroom has been built on brick piers. Underneath the building there appears to be remnants of a bitumen yard surface, with topsoil beneath. The site of the Police Stables and other outbuildings is therefore likely to survive in good condition, but there are no above surface remains.

Demolition of the classrooms on the site is well underway in accordance with development consent (DA 45393/2014) issued on 14 May 2014.

Should a subsequent investigation find that the stable's footings are worthy of heritage status, this does not automatically mean that the land cannot be developed. It may be that due to their position, they are recorded photographically and excavated. This will need to be determined once the archaeological investigation is completed as required by the Heritage Act and Gosford LEP 2014.

If a Gateway is issued, the Central Coast Regional Development Corporation will be formally consulted.

Part 4 Mapping

S55(2)(d) If maps are to be adopted by the proposed instrument, such as maps for proposed land use zones, heritage areas, flood prone land - a version of the maps containing sufficient detail to indicate the substantive effect of the proposed instrument.

Attachment A to this report contains all relevant mapping to the Planning Proposal.

Part 5 Community Consultation

Section 55(2)(e) Details of the community consultation that is to be undertaken before consideration is given to the making of the proposed instrument.

Subject to Gateway support community consultation will involve an exhibition period of 14 or 28 days. The community will be notified of the commencement of the exhibition period via a notice in the local newspaper and on the web-site of Gosford City Council.

The written notice will:

- give a brief description of the objectives or intended outcomes of the planning proposal,
- indicate the land affected by the planning proposal,
- state where and when the planning proposal can be inspected,

- give the name and address of Gosford City Council for receipt of submissions, and

- indicate the last date for submissions.

During the exhibition period, the following material will be made available for inspection:

- the planning proposal, in the form approved for community consultation by the Director-General of Planning,
- the gateway determination, and
- any studies relied upon by the planning proposal.

Conclusion

Early in 2014 Council resolved to investigate whether the footings of the Sergeants' residence/police station should be included as a heritage item in Gosford LEP 2014. An Archaeological Assessment has been undertaken and recommends that the site of the Sergeants' residence/police station on Lot 6 Sec 81 DP758466 Mann Street, Gosford be included in the LEP. In addition, the Assessment also identified footings of the police stables on Lot 1 DP 123379 corner of Mann Street and Georgiana Terrace, and recommends that these also be included as a heritage item in Gosford LEP 2014.

The Planning Proposal addresses the findings of the Archaeological Assessment by proposing to include the site of the Sergeants' residence/police station and the footings of the police stables as a heritage items in Gosford LEP 2014. It is proposed to identify the site of the Sergeants' residence/police station as a separate item to the adjacent School of Arts building, given that it is located on a different allotment. However, as the footings of the police stables are on the same allotment as the School of Arts it is reasonable to include these footings as an addition to heritage item no 36 on Lot 1 DP 123370.

The CCRDC has raised concern over the listing of these footings as heritage items especially those of the stables. This concern is unfounded as the identification of the Sergeants' residence site and police stables footings as heritage items in Gosford LEP 2104 will not prevent potential future development of the site. It will, however, require an archaeological investigation to be carried out to determine available options.

Should Council wish to reconsider the matter after public exhibition where no submissions objecting to the matter have been received, Part D of the recommendation should be amended to include the words: "After public exhibition of the Planning Proposal a report is referred to Council on the matter."

FINANCIAL IMPACT STATEMENT

The recommendation does not impact on Council's financial position.

Attachments: A Planning Proposal Mapping

B Letter from Central Coast Regional Development Corporation (ECM

Doc # 18526077)

Tabled Items: Archaeological Assessment Report (ECM Doc # 16215598)

RECOMMENDATION

A Council initiate the Local Environmental Plan 'Gateway' process pursuant to Section 55 Environmental Planning and Assessment Act by endorsing the preparation of a Planning Proposal as outlined in this report for the amendment of Schedule 5 Environmental Heritage in Gosford LEP 2014 to include the site of the Sergeants' residence/police station on Lot 6 Sec 81 DP758466 Mann Street as an archaeological heritage item, and the footings of the police stables on Lot 1 DP 123370 as part of heritage item no. 36.

- B Council notify the Department of Planning & Environment of Council's resolution requesting a 'Gateway' determination pursuant to Section 56(1) Environmental Planning and Assessment Act and forward the Planning Proposal and all necessary documentation according to their requirements and this report.
- C After public exhibition of the Planning Proposal, should the Minister for Planning support it, if no submissions objecting to the planning proposal are received, the Planning Proposal is to be sent to the Department of Planning & Environment in order to make the plan.
- D Council seeks delegations from the Department of Planning & Environment for this Planning Proposal.

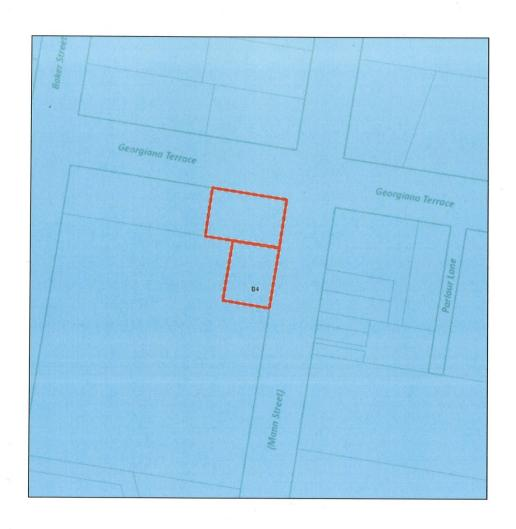
Any delegation to Council is to be delegated to the Chief Executive Officer - Paul Anderson, per s381 of the *Local Government Act 1993*, who will complete the "Authorisation" on behalf of Council and submit to the Department of Planning & Environment.

ATTACHMENT A – Planning Proposal Mapping

APPENDIX 1 - Aerial Photograph

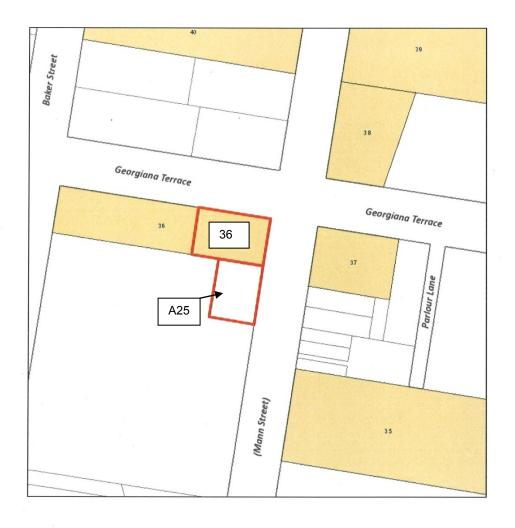


APPENDIX 2 - Existing Zoning under Gosford LEP 2014



B4 Mixed Use

APPENDIX 3 - Heritage Items under Gosford LEP 2014



Brown Shading - Heritage Items as mapped in Gosford LEP 2014-10-03

Item 36 (red outline) - Proposed amendment "Former School of Arts and footings of police stables"

Item A25 (red outline) - Proposed "Site of former Sergeants' residence/police station"

ATTACHMENT B - Letter from Central Coast Regional Development Corporation



16 The Avenue Mt Penang Parklands KARIONG NSW 2250 ABN 55 004 650 406

Reference: D/40/10

7 August 2014

The General Manager Gosford City Council PO Box 21 Gosford NSW 2250

Attn: Danielle Dickson

Dear Danielle,

FORMER GOSFORD PUBLIC SCHOOL - ARCHAEOLOGICAL ASSESSMENT

Reference is made to your letter dated 23 July 2014 (Ref:14431515) in which you provided a copy of an archaeological assessment commissioned by Council relating to the site of the Former Police Station and Sergeant's Quarters.

As you are aware this particular site was rezoned in February 2014, following extensive community consultation and subsequent approval by the Minister of Planning and Infrastructure to a State Significant Site (SSS) Study and gazettal of SEPP Amendment (Gosford Cultural Precinct) 2014. The approved SSS Study considered matters of heritage significance and appropriate controls are included in the site specific Gosford Waterfront Development Control Plan that the Director General of the Department of Planning and Infrastructure approved on 26 March 2013. We are of the opinion that this recently approved planning framework provides sufficient controls for the management of items of heritage or potential significance on the former Gosford Public School site.

We are disappointed that we were not consulted nor made aware of the preparation of the archaeological assessment, noting that we have recently been through a development application process with Council for the demolition of the school facilities.

We advise that we have awarded a contract for the demolition of the former school facilities and the works will be implemented in accordance with the approved development consent over the coming months. With regard to the items and potential items of significance identified in the archaeological assessment, we note that the following construction management controls will be implemented by the demolition contractor to ensure disturbance to these items do not occur:

- Former School of Arts building an exclusion zone will be provided to this building and no works are being undertaken to this building other than ensuring the continuation of supply of services.
 The footings of the former Police Station – the visible footings and the mapped
- The footings of the former Police Station the visible footings and the mapped location of the former building will be included in a restricted work area. All heavy

T 02 4340 1002 F 02 4340 1115 E info@ccrdc.nsw.gov.au www.ccrdc.nsw.gov.au

machinery will be excluded from this area and only above ground structures (not relating to the footings) will be removed i.e. the picnic shelters and small amenity block. No excavation will be permitted in this restricted work area.

3. Potential remains of the Police Stables – a work method statement will be developed with the contractor to ensure the demolition of the timber demountable

- (identified in the locality of the potential remains of the Police Stable) occurs without disturbance or excavation to the underlying ground.

 4. An unexpected finds protocol will be implemented across the entire works to ensure any relics (previously unidentified) that may be encountered during the demolition works are appropriately managed.

Finally, we wish to note that the archaeological assessment confirms that no above ground surface remains of the Police Stables were identified and that insitu remains may survive underneath the ground surface. We note that the construction of the demountable footings would have significantly disturbed this area and our geotechnical investigations indicates significant site disturbance across the site. There is a possibility that the remains have already been destroyed and we are of the opinion that the presence (or not) and actual condition of any remains should be confirmed prior to any consideration for listing within the Gosford LEP 2014.

Yours sincerely,

Greg South EXECUTIVE MANAGER

Email: greg.south@ccrdc.nsw.gov.au Telephone: (02) 4340 1002